VICTORIAN HISTORY OF MOSTON



Title	Four Lane Ends
Туре	Semi Detached Cottages
Date Produced	20 th Feb 2024
Internal Reference	E66P
1840 Owner	Lord Crewe
1840 Occupier	James Hitchenson
Tithe Map Apportionments	244a, 257
1840 Area	1/3 rd Acre



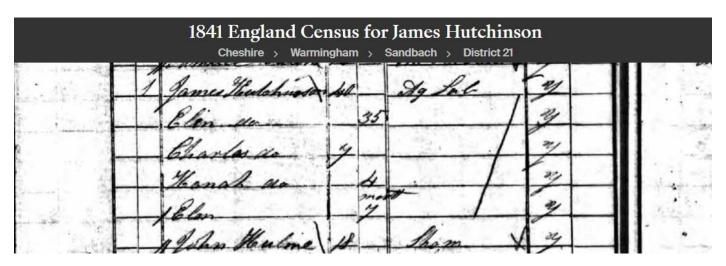


On the tithe map of 1840, the occupier at Four Lane Ends was a James Hutchinson. At this stage the property would have been a single cottage tied into Flash Farm so James was probably a farm labourer for the Hassall family

The adjacent field 244 was occupied by Thomas Hassall who was the grandson of Matthew Hassall (1788-1847) who resided at Flash Farm just down the road.

Matthew Hassall had previously taken out a lease for three lives on the cottage and croft in 1812. The property was then known as "Part Late Bostocks" giving a clue to the historic lessee

	Township 🔺	Parish 🍦	Plot 🔶	Landowner(s) 🖨	Occupier(s) 🛊	Plot Name [♦]	Land Use [♦]	Acres 🛊	Roods	Perches (
	Elton	Warmingham	244a	Lord Crewe	James Hitchenson	House and Garden		0	0	25
	Elton	Warmingham	257	Lord Crewe	James Hitchenson	Inclosure		0	0	30
S	ource : 1840 T	ithe Map App	ortionme	ent for Elton						



Source : National Archives 1841 census

John Hulme a young shoemaker was a lodger at the house at the time. He was the son of William Hulme who lived 100m away at Elton Villa. He was in all likelihood an apprentice to William Spode, a shoemaker at Watch Lane Cottage and after William died in 1854, he moved to Watch Lane Cottage where he continued the business.

By the 1851 there was a new tenant in the property and and there may have been others in the intervening period as workers came and went. Eventually, John Aldersay arrived at the property some time in the 1850's giving some long term stability to the tenure.

1851 England Census for Joseph Nixon Cheshire > Elton > Sandbach > 13												
Soupe chieron	Heard A	na al	Miller		to Hurleston							
Elizabelt 20	- Saug -	The			to Newton							

Source : National Archives 1851 census

18	1861 England Census for John Aldersea Cheshire > Elton > Sandbach > District 17												
John aldersea	Head	Hun	60	Farment 8	acres >								
Sarah aldersen	With	mar	01.	Brick	mens Withe								

Source : National Archives 1861 census

By the 1861 census, the occupant of the property was John Aldersay, a small time farmer who had previously been farming at Ettiley Heath about a mile away.

John Aldersay had been leasing Four Lane Ends from Thomas Hassall of Fields Farm and when Thomas died on the 5th Jun 1867, the lease expired and a new one was drawn up for John. As with almost all new leases at the time, this was on a "rack rent" basis, so rather than "for life", the initial rent was set at £10 and 10 shillings per annum but with a clause which would allow increases under market conditions. This clause doesn't though seem to have been invoked for many years.

John Aldersay leased 3 acres 5 perches which was the whole of plot 244 on the tithe map. The census returns also indicate he was farming a further 5 acres elsewhere

In the 1861 census, John's son Samuel, a brickmaker was also living at the property. Their neighbour at Elton Cottage next door was a James Harrison, brickmaker so it is entirely likely that Samuel was working with him. On the 1840 tithe map, 18 acres of land in the immediate vicinity were recorded as brick fields though by the time of the first OS Map of 1875, the activity seems to have disappeared.

e e e e	U	36 Samuel Correction
" Cottage and Sand late in Search to Thomas Hafsall	3 . 5 John aldasay	13 . 16 . 8
h1 7 111 0 1	3 10 1 3 11	1211.00.112

Crewe Estate Accounts 1868

1871 England Census for John Aldersy Cheshire > Elton > ALL > 18											
1 John aldersog	Head wife	Lav/	¥1 ¥1	Januer of Jane Works							

Source : National Archives 1871 census

In 1871 another of his sons, also John was living with him. John junr was an employee of the rapidly expanding Foden's Iron Works in Elworth.

3 72 Stenry &. Gear Blackburn Jan Aldersey Elton 10. 1108.

John senior died in 1872 and presumably Lord Crewe allowed his son to take over the lease with his mother Sarah living with him.

It is a known fact that Four Lane Ends was rebuilt in 1877 and it would be nice to think that the bricks were some of the last to be produced in the local area. The gable ends of the property as well as the date, have a Bears Paw effigy on its side confirming it to be part of the Crewe estate.

The Crewe Estate records show that John Aldersay paid a full rent of £10 10s throughout this period so it is likely that John and his mother remained in the old house whilst the new one was being built. Once the build was completed, they moved in and the old cottage was demolished giving the space for the detached cottage to be built.

Description of Property.	Quantity. A. R. P.	Tenants' Names.	Arrears. Yearly Rent.
22 Cottage and Land	2	3. 25 John Aldersey	10 . 10 .
33 Newly erected Cottage and Sarde adjoining John Aldersey's M: 23	N-1	, 20 Richard Shillips	5 . 10

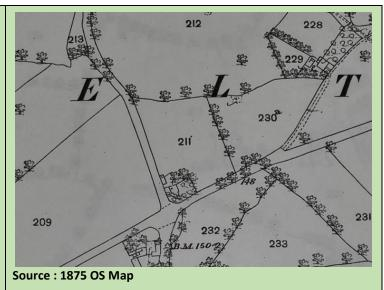
Crewe Estate Annual Rental & Accounts 1878-79 Elton. CRO Ref 59/5/114



By the 1881 census the widow Sarah Aldersay was at the new property with her son John now described as a labourer and farmer of 2 ¾ acres, slightly less than previous due to land given up for the other cottage.

This land would be the original plot 244 on the tithe map now divided to 211 and 230a on the new OS map both fields being designated as for arable use.

The Crewe records and census confirm the first occupant of the second cottage was a John Phillips.



	1881 England Census Cheshire > Elton > ALL > District 18													
Celtru	ور برندیوک	Borogi of	Manisipal Ward of	Parlitment		t Te	Hamilat of	Urban Souitary District o						
BOAD, STREET, and No. or NAME of 1	de.	USEE Duits- ballding (B.)	UME and Surname of each Person	RELATION to Head of Family	CON- DITION as to Marriage	AGE last Birthday of Hain Franks	Rank, Profe	ssion, or OCCUPATION						
aurela	ad 1	14	Ad Tullips	Hay Wife	Mus	50 116	ay. lut.							
		Lu	and de	Daub de	Horn	4	Selecta dr	6						
			Mining de	flanding	-	ahi Ai	Pot -	utan!						
Anoc De	nd !!	1	her de	Ind	ture	115	Satnirg.	Towner - The lick						


Source : National Archives 1881 census

By 1891, Richard Phillips was widowed and still a farm labourer. His eldest daughter Mary had married Richard Mulliner who worked on the railways. In the early 1900's, the family moved to Crewe where John retired but lived for a further 20 years. Sarah Aldersay died in 1884 leaving her son John on his own. He retired again in the early 1900s and moved to Longfold on Clay Lane. Both John and his mother were recorded as "Living off their own means" indicating that they had some wealth.

So early into the twentieth century, there were new tenants in both properties, Samuel Paddington and Samuel Lewis with Samuel Paddington taking over as the stockman at Flash Farm and paossibly helping at Crabmill Farm as well with it being held by the same farmily, by the the Oultons. As with his own predesessor, Samuel Lewis was a railwayman and was the son of Samuel Lewis of Walnut Tree Farm, a reasonably wealthy freeholder on Plant Lane Moston.

1891 England Census for John Alderdy

Cheshire > Elton > ALL > District 18



Source : National Archives 1891 census

		1901 I		shire > Elton > Sa	or Fran		Pade istrict		gton	
For Lane Endo	1		N	Same Lewio	Head	M	24	4	Railway Heldayer	Worker
			1	Elizabeth - de .	wife	M		25	v 1 1	
		_	_	mmam do -	Daughte	-	_	4	2	
			-	Elizabeth - do.	-do -		-	3	1	
				Richard - do-	Son		1		V. Aratter	
For hane ondo	1		-	Same Jaddington	n Head	M	65	_	Stock man in Farm	Worker
			_	Sarah . do -	Wife	M		60	MAN	ent
	-		-	grant . do.	Son	S.	27		Dene mull Labour	Worker
				francis do.	-do-	S.	26		Steam Hannes Truck	Workey.
	_		_	Elgabeth do.	Daughter	S	24	24		1
				Fled: . do.	Sow	S.	19		Thouldor apprentia	Worther

Source : National Archives 1901 census

Samuel Paddington's time at Elton was shortlived as he passed away in about 1909 leaving Sarah with her eldest son Frank. In the meantime Samuel Lewis's family had grown to seven children (with plenty more to come)

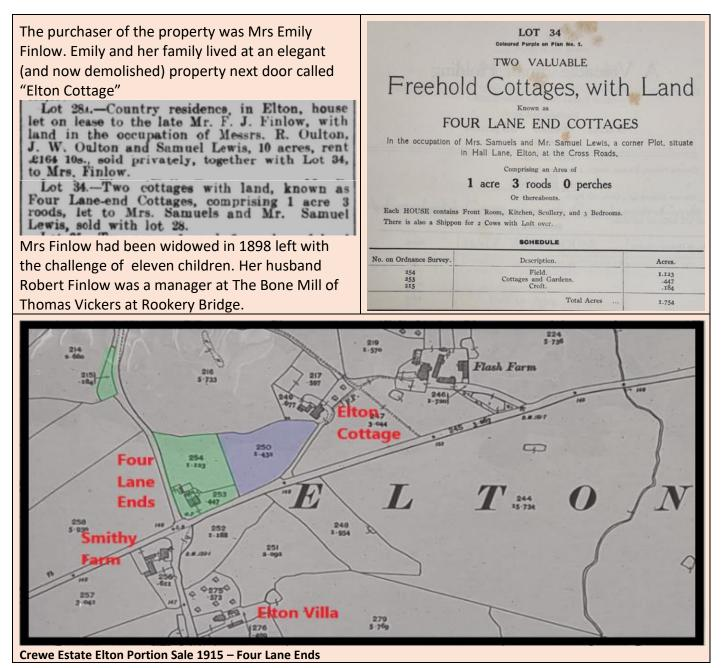
Both properties were recorded as having five habitable rooms so ther ewill have been a noticeable difference in utilisation of space. I wonder if the Paddington's lend a bedroom to his neighbour?

1911 England Census for Frank Paddington												
Cheshire > Elton > ALL > 18												
		*		0.	6.	Te .	8, 9,		10. 19/1	IL.	12.	
1 Hrank Padduiston	Head	38		Lingle			10	Brue	Work Jabiur	Pone Manuf.	Werkert	
2 Jarah any Paddinglos			40	Vidow	43	6	6-	-				
8	Rail	1	/					1.1.1.1	A CONTRACT	Son and		

	1911 England Census Cheshire > Elton > ALL > 18													
1	Samuel Lewis	Head	34	2	Married	Not-	124	10	Hel.	Platelayor	Labourn 516	Railway boy.	Worker	
2	Eliza Lewis	Wife		35	Married	14	7	7	Nil					
3	Elizabeth Lewis	Daughter	1	13				1. 1	111	Ichool	390		0	
4	Richard Lewis	Son	11			120 11				School	CALL AND A		I	
5	Walter Lewis	Son	9				111			Ichool				
6	Mary Lewis	Daughter		6			10000			A Contraction	a Maran		1111	
7	Ethel Lewis	Daughter		4		10				Are la ter				
8	Ernest Lewis	Son	3	120	101 10.5		13.00		13.81	- The second	States 1	A MARKET ANY		
9	Reginald Lewis	Son	1		Margar T	- Contraction	1.090		1	1113		the property and		
10							-			D	a martin a train			

Source : National Archives 1911 census

In 1915 the occupiers had a new private landlord after the property became one of the erliest in the Crewe Elton Estate to sell during a process which took about 3 years. It is odd that one of the properties is shown as in the occupation of a Mrs Samuels even though Frank Paddington was on the voters roll throughout until 1929.



1 Frank Paddueston	Head	years months. 49 1	single	Bheshire Boppenhall		Carter 119/6	Mesurs J Bring & Son Wire Manpipaeture!	Elborth of
2 Sarah ann Paddington	Mother	80 3 F	i widow {	Cheshiro		none		To Vanawaen
3 Elizabeth ann Paddington	Lister	43 3 F	Sengle	Cherhine Elton		Home Duties		
+ Barbara Paddington	Heice Visitor	1167	F Miles		whole bine	June Duries	Visitor	
5								

Source : National Archives 1921 census

1 Samuel Lewis	7/.1	years. m	ionths.	1 married	Moston San Mach		Platelayer Railway	Railway bompang L. N. Wy	Ellin Sandbach .
							Housewife	London & North Western Ry.	bestire At Home
2 Eliza. Lewis	Wife	46	11	t Married	6 hestire		Agaillational Labour	Autor Galler	Fields Farm
3 Richard Lewis		1			Eltor Mandlach		Labre Agricultralit		Ellon Sandhard blog
Walter Lewis		1 1			Elt. 5 11 1	-	109 Labourer	Rollongdon & North	Low besteam She
⁵ Ernest Lewis						Whole Time	store tripo, - can	"Western Railway 530	brewe 043
Reginald Leuris	Sm	11 1	D u	Both a	Ellen Sandbach	Whole Time			
Frances May Lewis	a. Mer	0	4 1	Bath Shine	Ellen Sandlach	Whole time			
⁸ Edith Leuris	Daughter	4	+ F	Bath	Ellon Sandbach	Whole ame			
9 Harold Lewis		1		Bath (Sheahire Ellon Sandlad	Whole			
10 Albert Lewis		5 0	3 M	Alive Bath S	Cheshire Ellow Sandbach Cheshire	lime			
voluce - ar	Son	3 8	R. M	Aline	6 heatire				

Source : National Archives 1921 census

RATING	AREA MENT AREA		VAL	UATION LIST for the		I	Parish of	đ	lon
NT OF ASSESSMENT	NAME OF OCCUPIER	NAME OF OWNER	DESCRIPTION OF PROPERTY 4	NAME OR SITUATION OF PROPERTY 5			ESTIMATED EXTENT 6	CLASS FOR DEDUCTIONS	GROSS VALUE WHERE REQUIRED TO BE ASCERTAINED 7
4	Country Hintow	Frederick J. Finlow	House + Garden		4	4	2 .		60
6-	Frank Paddington			Hour Same Cards	5	5			10
6	Conily. Fintow Grank Paddington Damuel Lewis		-		6	6			8

Rates Return for Elton 1930 – Cheshire Archives Ref LRC 17-11-6

E.COX & SO Taip 91alian Here copar CAREY 57 LONDON W.C.Z.	This Conveyante is made the twenty third day of July a One thousand nine
	hundred and twenty nine 324 3944 Trederick James Tinlow of - Brookside Sandbach in the County of Chester Lieutenant Colonel in His - Majesty's Army (hereinafter called "the undor") of the one part and The Brilesh Joda Company Limited whose registered office is situale

unto the Company Tristly - (1) [159] country residence logether with the grounds gardens buildings lands and heredilaments therete belonging situate in the Town hup of Ellon in the Parish of Warmingham in the Count of Chester near to the road leading from Wheelock to Warmingham known as Hall have bounded on the Northerly and North Easterly sides thereof by other land of the Company on the Southerly side in part by Hall Lane aforesaid and in other part by the property secondly herein described on the Misterly side thereof in part by the property secondly herein described and in other part by the road leading from Grewe to Warminghand and containing in the whole len acres and thereby perches or thereabouts all which properly firstly herein described is for identification only more particularly delinealed and coloured blue on the plan herelo annexed And secondly all those two collages with the outbuildings land and gardens thereto belonging known as Tour Lane End collages now in the occupations of Frank Naddington and Samuel Lewis situale adjoining and on the South Westerly side of the property firstly herein described all which properly secondly herein described contains in the whole one acre lar roads and deven perches or thereabouts and is more particularly defineated . and coloured pink on the plan herelo annexed UN \$5939 The same Unlo





MEMORANDUM that by a Conveyance made the seventeenth day of July 1978 between BRITISE SODA COMPANY LIMITED (the Vendor) and MERNES LANGE (the Purchaser) of the land and buildings known as one of the two dwellings comprising The Cottages Four Lane Ends Liton Sandbach Cheshire (being a part of the withindescribed property) was conveyed to the Purchaser in fee simple and his right to the production of the within-written Daed was thereby acknowledged. The said Conveyance granted and reserved certain essenents and other rights is imposed covenants on both the Vencor and the Furchaser.

MEMORANDUM that by a Conveyance made the third day of November 1978 between The BRITISH SODA COMPANY LIMITED (the Tender) and GLI COND JOHN KALLEY MARY WALLEY and EDWARD ALEXANDER JOHN WALLY (the Uncersers) the land and buildings known as the other of the two dwellings comprising The Cottages Four Lane Finds Elton Sandbach cheshire (being a part of the within-described property) was conveyed to the Purchasers in fee simple and their right to the production of the within-written beed was thereby acknowledged. The said Conveyance granted and received certain easements and other Fights and imposed covenants on both the Vendor and the Purchasers.

Chronological list of Owners and Occupiers

		First Manage		the set		Years at	0		Others
	Source	First Name	Surname	Lived	Age	Property	Occupation	Status	Other
Drig	inal Cotta	age							
1840	Tithe	Hungerford	Crewe	1812-1894	28	0	Gentleman	Owner	
1840	Tithe	James	Hitchinson	1785-?	55	?	Agricultural Labourer	Tenant	Tied Cottage Flash Farm?
1841	Census							Tenant	
1851	Census	Joseph	Nixon	1820-1894			Miller	Tenant	
1861	Census	John	Aldersay	1800-1872	61		Farmer	Tenant	Took over lease in 1857
1871	Census	John	Aldersay	1800-1872	71		Farmer	Tenant	
New	/ Semi-De	tached Cot	tages						Built 1877
1881	Census	Sarah	Aldersay	1800-1884	81		Widow	Tenant	
1881	Census	Richard	Phillips	1831-1922	50		Agricultural Labourer	Tenant	
1891	Census	John	Aldersay	1835-1912	56		Farmer	Tenant	son of John & Sarah
1891	Census	Richard	Phillips	1831-1922	60		Agricultural Labourer	Tenant	
1901	Census	Samuel	Paddington	1836-1903	65	c3	Farm Stockman	Tenant	
1901	Census	Samuel	Lewis	1877-1937	24	c30	Railway Platelayer	Tenant	
1911	Census	Frank	Paddington	1872-1956	39		Bone Works Labourer	Tenant	son of Samuel
1911	Census	Samuel	Lewis	1877-1937	34		Railway Platelayer	Tenant	son of Samuel
1915	Crewe Sale	Samuel	Lewis	1877-1937	38		Railway Platelayer	Tenant	
1915	Crewe Sale	Mrs	Samuels					Tenant	?
1915	Crewe Sale	Emily	Finlow	1849-1938	66		Widow	Owner	Private Sale
1921	Census	Samuel	Lewis	1877-1937	44		Railway Platelayer	Tenant	
1930	Rates	Frederick	Finlow	1879-1959	51			Owner	Son of Emily
1930	Electors Roll	William	Kerr	1905-1994	25		Salt Worker	Tenant	
1930	Electors Roll	Arthur	Aldersay					Tenant	Related?
1935	Electors Roll	James	Green					Tenant	also Harriet Strain
1936	Tithe Rents	British Soda	Company Ltd				Salt Mining Company	Owner	
1939	Nat Register	William	Kerr	1905-1994	34		Salt Worker	Tenant	
1939	Nat Register		Phillips	1885-	54		Salt Worker	Tenant	
1950	Electors Roll	William	Kerr	1905-1994	45		Salt Worker	Tenant	
1950	Electors Roll	John	Phillips	1885-	65		Salt Worker	Tenant	
1970	Electors Roll	Leslie	Scotting						
1970	Electors Roll	Edward	Walley						