VICTORIAN HISTORY OF MOSTON



Title	Smithy Farm, Elton
Туре	Cottage
Date Produced	20 Feb 2024
Internal Reference	E26P
1840 Owner	Lord Crewe
1840 Occupier	Kester Kettle
Tithe Map Apportionments	158a, 158, 170
1840 Area	6 Acres, 1 Rood, 30 Perches





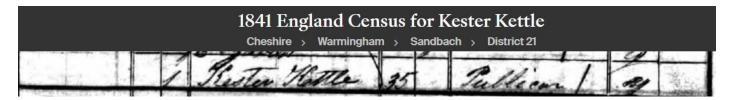


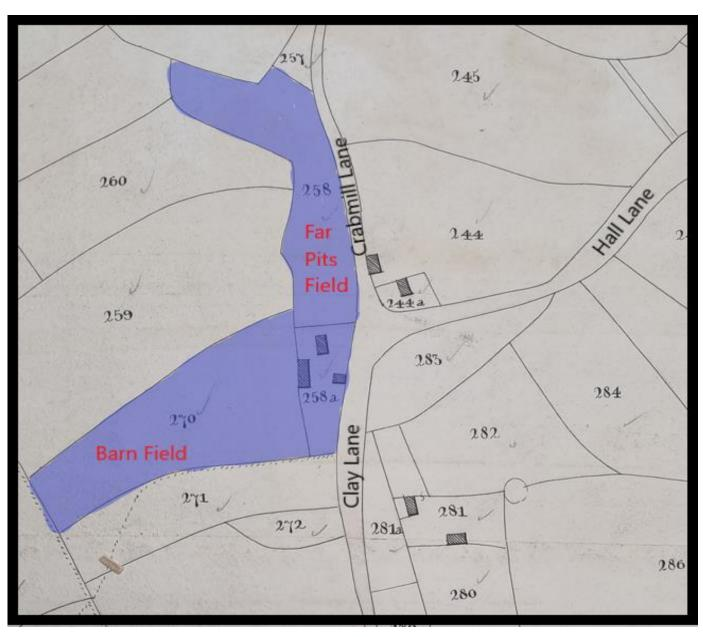






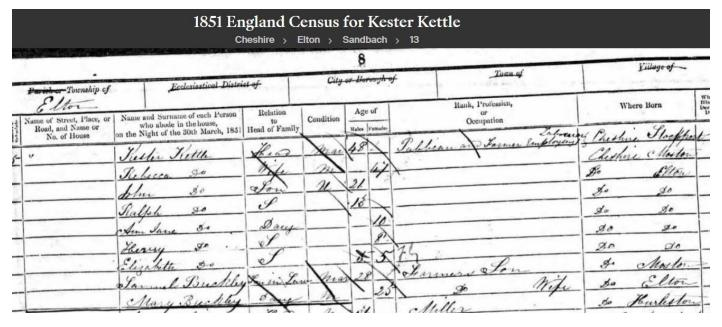
By the time of the 1840 tithe map, the occupier of Smithy Farm was Kester Kettle and this was confirmed in the 1841 census a year later. As with virtually the whole of the township of Elton, he was a tenant of Lord John Crewe. Also in the house was his wife Rebecca, six children and 2 labourers.





Township Å	Parish 🛊	Plot \$	Landowner(s) 🔷	Occupier(s)	Plot Name [♦]	Land Use	Acres	Roods	Perches
Elton	Warmingham	258	Lord Crewe	Kester Kettle	Far Pits Field		2	2	23
Elton	Warmingham	258a	Lord Crewe	Kester Kettle	House and Garden		0	2	20
Elton	Warmingham	270	Lord Crewe	Kester Kettle	Barn Field		3	0	27


Kester Kettle originally came from Stockport and lived in Elton for some time in the 1830's (where he had relatives) until the mid 1850's where he was a farmer but also supplemented his income by running a public house on the same premises known as "The White Hart Inn".



National Archives 1851 census


		Sandbach Pollin	g DistrictHUN	DRED OF NORTHWICH	.—Congleton Division. 19
timility-	No.	Christian Name and Surname of each Voter at full length.	Place of Abode.	Nature of Qualification.	Street, Laon, or other like Place in this Township, and Number of Blume (if any) where the Property is distance, or name of the Property if known by any, or Name of the occupying Tenant or if the Qualification conteil of a few-te-farge, then the Names of the Owerse of the Property out of which each Rent is issu- ing, or some of them, and the situation of the Property.
	7488	Kettle Kester	Elton	freehold house and land for lives	White Hart inn

Electors Roll, 1843



Crewe Estate Account Books 1846-1955 Cheshire Archives DCR-59-2

Kester first appeared on the electors roll in 1837 and moved over the township boundary into Moston in 1855 after the lease expired and he took over the tenancy of Watch Lane Farm. At that stage he transferred the public house licence to his son though this arrangement didn't seem to last long and the licence was not renewed in 1860. The consequence of the historic lifehold lease expiring and a new "rack2 rent being introduced was an increase from 10 shillings to forty one pounds annual rent.



Crewe Estate Account Books 1846-1955 Cheshire Archives DCR-59-2

SANDBACH PETTY SESSIONS.

Town-Hall, March 12, 1855.

C. J. Ford, R. Wilbraham, jun., and G. W. Latham, Esquires.

The following Public-house Licences have been transferred:

The White Hart, Elton, from Easter Kettle to

Source: Cheshire Observer 17th March 1855

LICENSING DAY AT MIDDLEWICH.—At a petty sessions held at the Town Hall, Middlewich, on Monday last, being the adjourned licensing day for the Hundred of Northwich—present, James F. France, Esq., in the chair; Archdeacon Wood, R. Wilbraham, G. J. Shakerley, and W. Worthington, Esqrs., the publicans' licenses which were deferred from the general licensing meeting were renewed. They were all renewed except those to the White Hart, in Elton and to the house of George Buckley, in Warmingham.

Source: Cheshire Observer 29th September 1860

Kester Kettle died on 4th December 1882 at Watch Lane Farm in Moston and in his will he left his interest in eleven properties to his four surviving children) Of these properties, 3 were in Ettiley Heath, 2 in Elton and 6 at Wheelock.

In 1861, Kester's son John was still at the property and still described as a publican and farmer. The farming enterprise was by then somewhat more substantial with John farming 24 acres. Whether John's public house licence had been renewed or he was working in another public house is unclear.

Either way in 1861 as a widower after his wife died, he moved to Elworth to live with his sister's family and he died there some 10 years later.

		1861 En Cheshir	gland Cer	isus for Sandbach			
the White Hart Son	1	Jarah Kettle	Head Wife	mar	3/ 26	Publican & Farmo of 21	
		Jumes Jane Kille	Laughter		* 2.	4	4

Source: National Archives 1861 census

Elton/cont do	36 John Kettle for the "White Had Season to Heater	1856 41
	Kettle and other Lands laid there	1857 41
		1850
7.		1860 41.
	George Harrison for the about	1861 41.
	George Harrison for the about forthe about forthe Sand for the land to the forthe sand to the forthe sand forthe s	3 1863 25
		1864 25
		1865 25
		1867 25
	alone . A	1868 25
"	colon Broad for Do from	3 /870 2.5
a	no. 19 hon delay 1871 -	3/87/ 28

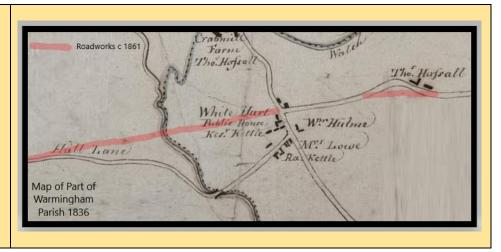
After John Kettle moved out, there was a short lived tenancy to George Harrison and when he moved on in 1870, John Broad moved in.

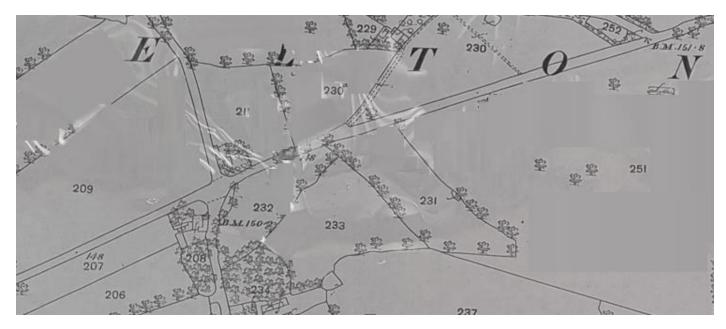
Soon after, he expanded the property further by taking on the "Broad Butts" field, plot 271 on the Tithe Map. On the 1871 census he was recorded as farming 9.5 acres which arises from this additional lease.

1871 England Census for Cheshire > Elton > ALI	
John Broad Sond Land 24 James 649t of James to	ife So Olioston

Source: National Archives 1871 census

George Harrison moved to the property in 1862 with a reduced rent from £41 to £24 per year. It can be seen from the first edition OS map that by then Hall Lane had been straightened and linked creating "4 Lane Ends" In all probability, this rent reduction coincided with the building of the new road





1875 OS Map 1st Edition

It was from John Broad's trade that the property got its current name "Smithy Farm" as although not mentioned in the 1871 census, John Broad was the son of William Broad the village blacksmith at Occleston Green.

In 1861 John was recorded as an apprentice blacksmith, no doubt under the guidance of his father and come the 1881 census he was noted as a blacksmith in Elton (The other Elton Smithy being found on Booth Lane next to the Fox Inn)

	18	881 Engl Cheshir		nsus for John 1			
Mu Mruch	Hack	Mal	35	Mac Kimite V.	Farmer giage	, de l	nidglairel.
When do	Zno	4	12	assists 3	tto Edidas	de	de
Huntis & do	Grange Contract		· 17		de	de	de

Source: National Archives 1881 census

<u>1891 England Census</u> for John Broad	
Cheshire > Elton > ALL > District 18	
mily Project Lett. Some de life A 14 Far sury de	X
Franclot de vant	

Source: National Archives 1891 census

John Broad continued at Smithy Farm til the turn of the century and then he moved to Warmingham. Perhaps he was inspired by the previous use of Smithy Farm as he took over as landlord of the Bear's Paw public house in Warmingham wher ehe spent the last 25 years of his life. With John Broad moving to Warmingham, Elton was in need of a need Blacksmith to serve all the farms in the area and it was to be

Herbert Lancaster who stepped into the role. Like John Broad, Herbert was the son of a blacksmith, this time James Lancaster from Sproston Green

	190		sus for Herb		ster			
For Janerido 1		Herbert	Lancaster	Head	M	25		Blacksmith
		many a'	-do-	Wife	M	-	21	V

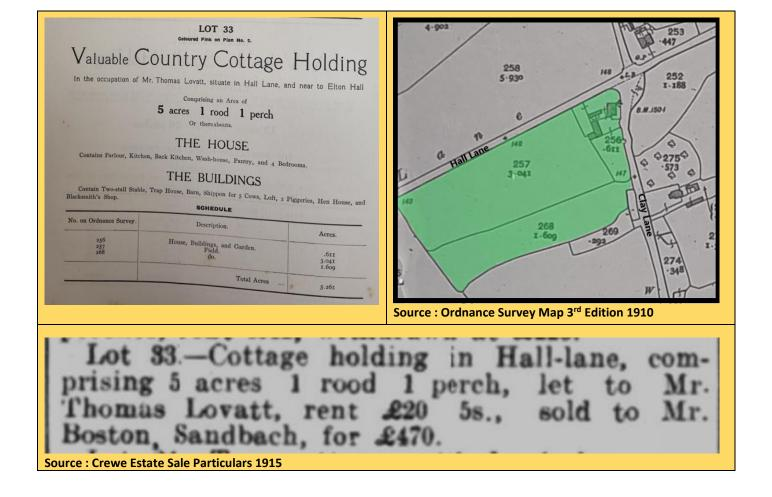
Source: National Archives 1901 census

1911 England Census for Thomas Lovatt Cheshire > Elton > ALL > 18											
Thomas Jovato	Head	29		Married	under	3,818	12.60	144	Engineers	Pattern Mafrer	From Loundry
Florence fovato	Wife	22	25	Married	one	none	_	-	-		

Source: National Archives 1911 census

Next to move in was the newly married Thomas Lovatt and his wife though his stay was short lived as four years later the Crewe estate was sold and I guess he simply didn't have the resourses to purchase the property so he moved the short distance down the road to Longfold where he spent the rest of his life until he died in 1960. Thomas and Florence only had one child Wilfred who they outlived after he died in Italy during hostilities in Italy.

Unlike his immediate predecessors, Thomas was not a blacksmith so from the census returns, it would appear that the property was used as a smithy for about forty years.



So, as mentioned, The Crewe Estate was put up for sale in 1915 as a result of diminishing yields from agricultural property and Lord Hungerford Crewe spending much less of his time in Crewe. It is of interest to note that in the sales particulars, there was still a reference to a blacksmiths shop so perhaps Messrs Lovatt and Boston were subletting part of the premises? If not, then blacksmithing activity discontinued in the first decade of the 20th century.

At the sale, the property was knocked down at £470 to Arthur Boston a bricklayer from Sandbach who took up residence and stayed there for about 18 years before selling to a farmer, Charles Hancock in the mid 1930s, probably 1935 after his wife died. Arthur lived out his days in Wimboldsley.

Charles himself was a farmer at Brook Farm on the otherside of Clay Lane with a need for a new home after the farmhouse at Brook Farm was demolished due to salt subsidence damage.

Adhur Boston	Read	3917	りか	marie	Warningham Eleshire	Brittel		Prichlager 565/A
Ethel Boston	Wife	37/0	F	morres	Juchouse Cheshire	Butish	4	Stome Duties
3 James Boston	Son	61:	3 m	Both {	Cheshine	British	Time	
Thomas Norton	Lon	512	m	Both &	They therine	Born	Whole Time	
Eunice Boston	Daughter	3/7	0	Hive	1 10 1 1 1/2 1	British		
Elian Henshuw	Weice	19/4	4 9	Lingle \	Holmes hope Cheshine	Born		General Domesti

Source: National Archives 1921 census - Smithy Farm

Chronological List of Owners & Occupiers

Year	Source	First Name	Surname	Age	Lived	Years at	Occupation	Status	Other
	Tithe	Hungerford	Crewe	38	1812-1894	0	Gentleman	Owner	Other
	Tithe	Kester	Kettle	37	1803-1882	c20	Publican Farmer	Tenant	White Hart Inn
1841	Census	Kester	Kettle	38	1803-1882		Publican Farmer	Tenant	
1851	Census	Kester	Kettle	48	1803-1882		Publican Farmer	Tenant	
1861	Census	John	Kettle	32	1829-1872	c15	Publican Farmer	Tenant	Son of Kester
1862	Crewe Estate	George	Harrison	?	?	8	Farmer	Tenant	
1871	Census	John	Broad	24	1846-1925	30	Blacksmith Farmer	Tenant	
1881	Census	John	Broad	34	1846-1925		Blacksmith Farmer	Tenant	
1891	Census	John	Broad	44	1846-1925		Blacksmith Farmer	Tenant	Went to Bears Paw
1901	Census	Herbert	Lancaster	26	1875-1964	c10	Blacksmith	Tenant	
1911	Census	Thomas	Lovatt	30	1881-1960	4	Fodens	Tenant	
1915	Estate Sale	Thomas	Lovatt	34	1881-1960		Fodens	Tenant	
1915	Estate Sale	Arthur	Boston	34	1881-1971	c18	Bricklayer	Owner	Paid £470, 5 1/4 acres
1921	Census	Arthur	Boston	40	1881-1971		Bricklayer	Owner	
1939	Register	Charles	Hancock	31	1908-1985	c50	Farmer	Owner	
1970	Electors Roll	Charles	Hancock	62	1908-1985		Farmer	Owner	